USACE - SPK Categorical Permission Public Notice: Attachment 2

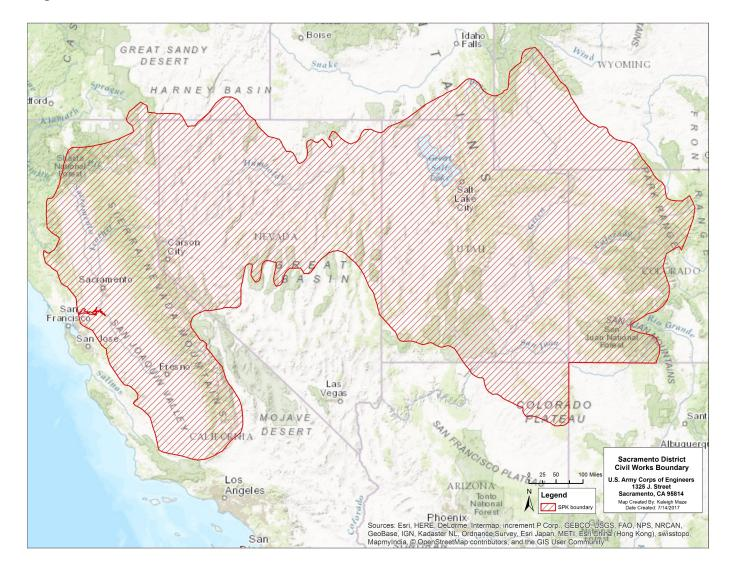


Figure 1. Map showing the USACE Sacramento District civil works boundary.

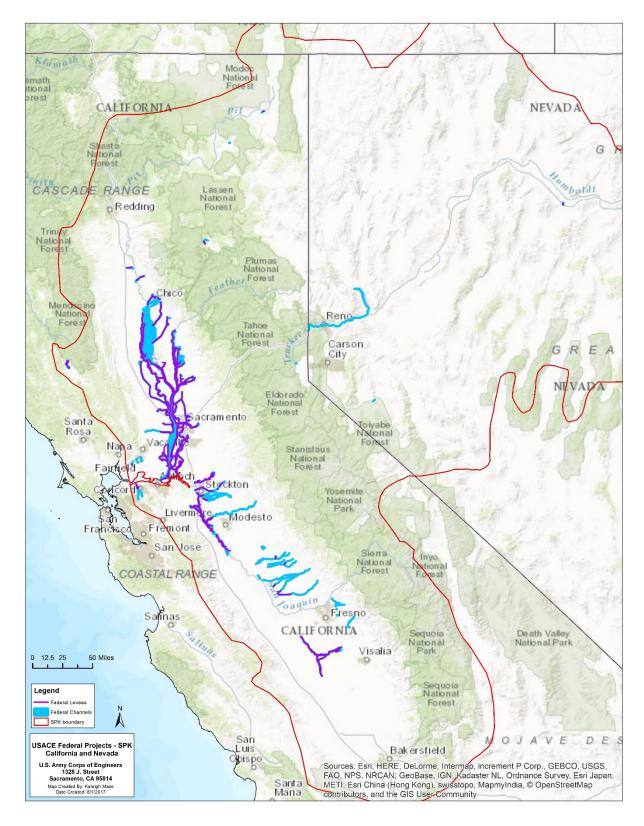


Figure 2. Map showing the USACE federal project levees and channels located within the Sacramento District in California and Nevada.

USACE - SPK Categorical Permission Public Notice: Attachment 2

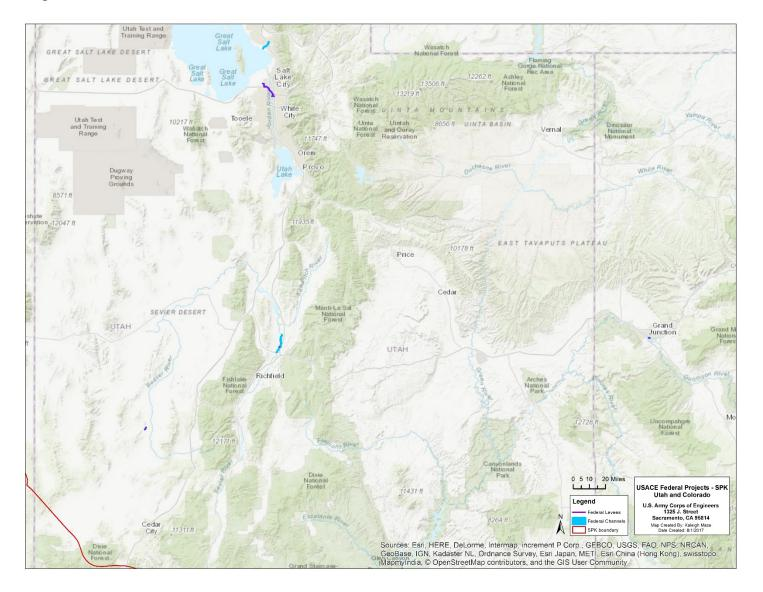


Figure 3. Map showing the USACE federal project levees and channels located within the Sacramento District in Utah and Colorado.