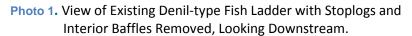
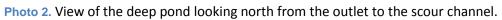

Appendix 2. Site photos.









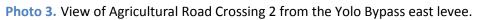




Photo 4. View of upstream, northern face of Agricultural Road Crossing 2 (looking south) showing excessive vegetation build-up clogging an undersized culvert.



Photo 5. View of downstream face of Agricultural Road Crossing 2 (facing south) showing vegetation build-up.



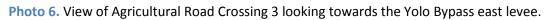




Photo 7. View upstream of Agricultural Road Crossing 3, showing vegetation growth concealing an undersized culvert looking north on road crossing.

