# APPROVED JURISDICTIONAL DETERMINATION FORM **U.S. Army Corps of Engineers**

This form should be completed by following the instructions provided in Section IV of the JD Form Instructional Guidebook.

## SECTION I: BACKGROUND INFORMATION

REPORT COMPLETION DATE FOR APPROVED JURISDICTIONAL DETERMINATION (JD): March 28, 2011 - Isolated

DISTRICT OFFICE FILE NAME AND NUMBER: Secremento District San Josquin Cross Valley Loop Transmission SPK

ь.	2011-00117	2011-00117		
C.		OUND INFORMATION: htty/parish/borough: Tulare		
	Universal Transverse Mercal Name of nearest waterbody: Name of nearest Traditional Navigable Wat Name of watershed or Hydrologic Unit Coc  ☐ Check if map/diagram of review area an ☐ Check if other sites (e.g., offsite mitigations)	e decimal format): Lat. 36.460973°, Long119.136004° for: 11 301611.31 4033716.68  er (TNW) into which the aquatic resource flows: Saint Johns River (HUC): Tulare-Buena Vista Lakes. California., 18030012 d/or potential jurisdictional areas is/are available upon request. on sites, disposal sites, etc) are associated with this action and are recorded on a different h jurisdictional and isolated, associated with this project.		
D.	D. REVIEW PERFORMED FOR SITE EVALUATION (CHECK ALL THAT APPLY):  ☐ Office (Desk) Determination. Date: February 2 & 3, 2011 ☐ Field Determination. Date(s):			
	SECTION II: SUMMARY OF FINDINGS A. RHA SECTION 10 DETERMINATION	OF JURISDICTION.		
	review area. [Required]  Waters subject to the ebb and flow of the	thin Rivers and Harbors Act (RHA) jurisdiction (as defined by 33 CFR part 329) in the e tide.  used in the past, or may be susceptible for use to transport interstate or foreign commerce.		
В.	B. CWA SECTION 404 DETERMINATION	N OF JURISDICTION.		
The	There Pick List "waters of the U.S." within Clear	n Water Act (CWA) jurisdiction (as defined by 33 CFR part 328) in the review area. [Required]		
	☐ TNWs, including territorial seas ☐ Wetlands adjacent to TNWs ☐ Relatively permanent waters² (R ☐ Non-RPWs that flow directly or ☐ Wetlands directly abutting RPW ☐ Wetlands adjacent to but not directly	s that flow directly or indirectly into TNWs octly abutting RPWs that flow directly or indirectly into TNWs that flow directly into TNWs waters		
	<b>b. Identify (estimate) size of waters of</b> Non-wetland waters: linear fe Wetlands: acres.			
	c. Limits (boundaries) of jurisdiction Elevation of established OHWM (if			
	Explain: The wetland ep19 mo waterbodies. It is isolated. ep	k if applicable): <sup>3</sup> d/or wetlands were assessed within the review area and determined to be not jurisdictional. eets the three wetland criteria, however it is not hydrologically connected to any other p19 is located in grazing land with an undulating landscape. Topographical rises prevent ep19 from having a surface hydrologic connection with another feature. ep19		

collects runoff from the surrounding topography but there is no outlet for the water in ep19 to go elsewhere. ep19 is

<sup>&</sup>lt;sup>1</sup> Boxes checked below shall be supported by completing the appropriate sections in Section III below.

<sup>&</sup>lt;sup>2</sup> For purposes of this form, an RPW is defined as a tributary that is not a TNW and that typically flows year-round or has continuous flow at least "seasonally" (e.g., typically 3 months).

Supporting documentation is presented in Section III.F.

a half-mile from Cottonwood Creek, a non-RPW that flows into a TNW, but there is an orchard located across that entire half-mile and there are several hills, all of which would obstruct overland flow between the two features.

## **SECTION III: CWA ANALYSIS**

#### A. TNWs AND WETLANDS ADJACENT TO TNWs

The agencies will assert jurisdiction over TNWs and wetlands adjacent to TNWs. If the aquatic resource is a TNW, complete Section III.A.1 and Section III.D.1. only; if the aquatic resource is a wetland adjacent to a TNW, complete Sections III.A.1 and 2 and Section III.D.1.; otherwise, see Section III.B below.

# 1. TNW

Identify TNW:

Summarize rationale supporting determination:

#### 2. Wetland adjacent to TNW

Summarize rationale supporting conclusion that wetland is "adjacent":

## B. CHARACTERISTICS OF TRIBUTARY (THAT IS NOT A TNW) AND ITS ADJACENT WETLANDS (IF ANY):

This section summarizes information regarding characteristics of the tributary and its adjacent wetlands, if any, and it helps determine whether or not the standards for jurisdiction established under *Rapanos* have been met.

The agencies will assert jurisdiction over non-navigable tributaries of TNWs where the tributaries are "relatively permanent waters" (RPWs), i.e. tributaries that typically flow year-round or have continuous flow at least seasonally (e.g., typically 3 months). A wetland that directly abuts an RPW is also jurisdictional. If the aquatic resource is not a TNW, but has year-round (perennial) flow, skip to Section III.D.2. If the aquatic resource is a wetland directly abutting a tributary with perennial flow, skip to Section III.D.4.

A wetland that is adjacent to but that does not directly abut an RPW requires a significant nexus evaluation. Corps districts and EPA regions will include in the record any available information that documents the existence of a significant nexus between a relatively permanent tributary that is not perennial (and its adjacent wetlands if any) and a traditional navigable water, even though a significant nexus finding is not required as a matter of law.

If the waterbody<sup>4</sup> is not an RPW, or a wetland directly abutting an RPW, a JD will require additional data to determine if the waterbody has a significant nexus with a TNW. If the tributary has adjacent wetlands, the significant nexus evaluation must consider the tributary in combination with all of its adjacent wetlands. This significant nexus evaluation that combines, for analytical purposes, the tributary and all of its adjacent wetlands is used whether the review area identified in the JD request is the tributary, or its adjacent wetlands, or both. If the JD covers a tributary with adjacent wetlands, complete Section III.B.1 for the tributary, Section III.B.2 for any onsite wetlands, and Section III.B.3 for all wetlands adjacent to that tributary, both onsite and offsite. The determination whether a significant nexus exists is determined in Section III.C below.

## 1. Characteristics of non-TNWs that flow directly or indirectly into TNW

# (i) General Area Conditions:

Watershed size: Pick List
Drainage area: Pick List
Average annual rainfall: inches
Average annual snowfall: inches

# (ii) Physical Characteristics:

(a) Relationship with TNW:

Tributary flows directly into TNW.

Tributary flows through **Pick List** tributaries before entering TNW.

Project waters are **Pick List** river miles from TNW. Project waters are **Pick List** river miles from RPW.

Project waters are **Pick List** aerial (straight) miles from TNW.

Project waters are **Pick List** aerial (straight) miles from RPW.

Project waters cross or serve as state boundaries. Explain:

<sup>&</sup>lt;sup>4</sup> Note that the Instructional Guidebook contains additional information regarding swales, ditches, washes, and erosional features generally and in the arid West.

		Identify flow route to TNW <sup>5</sup> : Tributary stream order, if known:
	(b)	General Tributary Characteristics (check all that apply):  Tributary is:  Natural Artificial (man-made). Explain: Manipulated (man-altered). Explain:
		Tributary properties with respect to top of bank (estimate):  Average width: feet  Average depth: feet  Average side slopes: Pick List.
		Primary tributary substrate composition (check all that apply):  Silts Sands Concrete Cobbles Gravel Muck Bedrock Vegetation. Type/% cover: Other. Explain:
		Tributary condition/stability [e.g., highly eroding, sloughing banks]. Explain: Presence of run/riffle/pool complexes. Explain: Tributary geometry: Pick List Tributary gradient (approximate average slope): %
	(c)	Flow: Tributary provides for: Pick List Estimate average number of flow events in review area/year: Pick List Describe flow regime: Other information on duration and volume:
		Surface flow is: Pick List. Characteristics:
		Subsurface flow: Pick List. Explain findings:  Dye (or other) test performed:
		Tributary has (check all that apply):  Bed and banks  OHWM <sup>6</sup> (check all indicators that apply):  clear, natural line impressed on the bank changes in the character of soil destruction of terrestrial vegetation shelving vegetation matted down, bent, or absent leaf litter disturbed or washed away sediment deposition water staining other (list):  Discontinuous OHWM. <sup>7</sup> Explain:
		If factors other than the OHWM were used to determine lateral extent of CWA jurisdiction (check all that apply):    High Tide Line indicated by:
(iii)	Cha E	emical Characteristics: racterize tributary (e.g., water color is clear, discolored, oily film; water quality; general watershed characteristics, etc.). xplain: ntify specific pollutants, if known:

<sup>5</sup> Flow route can be described by identifying, e.g., tributary a, which flows through the review area, to flow into tributary b, which then flows into TNW.

<sup>&</sup>lt;sup>6</sup>A natural or man-made discontinuity in the OHWM does not necessarily sever jurisdiction (e.g., where the stream temporarily flows underground, or where the OHWM has been removed by development or agricultural practices). Where there is a break in the OHWM that is unrelated to the waterbody's flow regime (e.g., flow over a rock outcrop or through a culvert), the agencies will look for indicators of flow above and below the break. <sup>7</sup>Ibid.

	(iv)	Biological Characteristics. Channel supports (check all that apply):  Riparian corridor. Characteristics (type, average width):  Wetland fringe. Characteristics:  Habitat for:  Federally Listed species. Explain findings:  Fish/spawn areas. Explain findings:  Other environmentally-sensitive species. Explain findings:  Aquatic/wildlife diversity. Explain findings:
2.	Cha	aracteristics of wetlands adjacent to non-TNW that flow directly or indirectly into TNW
	(i)	Physical Characteristics:  (a) General Wetland Characteristics: Properties: Wetland size: acres Wetland type. Explain: Wetland quality. Explain: Project wetlands cross or serve as state boundaries. Explain:
		(b) General Flow Relationship with Non-TNW: Flow is: Pick List. Explain:
		Surface flow is: Pick List Characteristics:
		Subsurface flow: Pick List. Explain findings:  Dye (or other) test performed:
		(c) Wetland Adjacency Determination with Non-TNW:  Directly abutting  Not directly abutting  Discrete wetland hydrologic connection. Explain:  Ecological connection. Explain:  Separated by berm/barrier. Explain:
		(d) Proximity (Relationship) to TNW Project wetlands are Pick List river miles from TNW. Project waters are Pick List aerial (straight) miles from TNW. Flow is from: Pick List. Estimate approximate location of wetland as within the Pick List floodplain.
	(ii)	Chemical Characteristics: Characterize wetland system (e.g., water color is clear, brown, oil film on surface; water quality; general watershed characteristics; etc.). Explain: Identify specific pollutants, if known:
	(iii)	Biological Characteristics. Wetland supports (check all that apply):  Riparian buffer. Characteristics (type, average width):  Vegetation type/percent cover. Explain:  Habitat for:  Federally Listed species. Explain findings:  Fish/spawn areas. Explain findings:  Other environmentally-sensitive species. Explain findings:  Aquatic/wildlife diversity. Explain findings:
3.	Cha	All wetlands adjacent to the tributary (if any) All wetland(s) being considered in the cumulative analysis: Pick List Approximately acres in total are being considered in the cumulative analysis.
		For each wetland, specify the following:
		Directly abuts? (Y/N) Size (in acres) Directly abuts? (Y/N) Size (in acres)

Summarize overall biological, chemical and physical functions being performed:

## C. SIGNIFICANT NEXUS DETERMINATION

A significant nexus analysis will assess the flow characteristics and functions of the tributary itself and the functions performed by any wetlands adjacent to the tributary to determine if they significantly affect the chemical, physical, and biological integrity of a TNW. For each of the following situations, a significant nexus exists if the tributary, in combination with all of its adjacent wetlands, has more than a speculative or insubstantial effect on the chemical, physical and/or biological integrity of a TNW. Considerations when evaluating significant nexus include, but are not limited to the volume, duration, and frequency of the flow of water in the tributary and its proximity to a TNW, and the functions performed by the tributary and all its adjacent wetlands. It is not appropriate to determine significant nexus based solely on any specific threshold of distance (e.g. between a tributary and its adjacent wetland or between a tributary and the TNW). Similarly, the fact an adjacent wetland lies within or outside of a floodplain is not solely determinative of significant nexus.

Draw connections between the features documented and the effects on the TNW, as identified in the *Rapanos* Guidance and discussed in the Instructional Guidebook. Factors to consider include, for example:

- Does the tributary, in combination with its adjacent wetlands (if any), have the capacity to carry pollutants or flood waters to TNWs, or to reduce the amount of pollutants or flood waters reaching a TNW?
- Does the tributary, in combination with its adjacent wetlands (if any), provide habitat and lifecycle support functions for fish and other species, such as feeding, nesting, spawning, or rearing young for species that are present in the TNW?
- Does the tributary, in combination with its adjacent wetlands (if any), have the capacity to transfer nutrients and organic carbon that support downstream foodwebs?
- Does the tributary, in combination with its adjacent wetlands (if any), have other relationships to the physical, chemical, or biological integrity of the TNW?

Note: the above list of considerations is not inclusive and other functions observed or known to occur should be documented below:

- 1. Significant nexus findings for non-RPW that has no adjacent wetlands and flows directly or indirectly into TNWs. Explain findings of presence or absence of significant nexus below, based on the tributary itself, then go to Section III.D:
- 2. Significant nexus findings for non-RPW and its adjacent wetlands, where the non-RPW flows directly or indirectly into TNWs. Explain findings of presence or absence of significant nexus below, based on the tributary in combination with all of its adjacent wetlands, then go to Section III.D:
- 3. Significant nexus findings for wetlands adjacent to an RPW but that do not directly abut the RPW. Explain findings of presence or absence of significant nexus below, based on the tributary in combination with all of its adjacent wetlands, then go to Section III.D:

# D. DETERMINATIONS OF JURISDICTIONAL FINDINGS. THE SUBJECT WATERS/WETLANDS ARE (CHECK ALL THAT APPLY):

1.	TNWs and Adjacent Wetlands. Check all that apply and provide size estimates in review area:  TNWs: linear feet, wide, Or acres.  Wetlands adjacent to TNWs: acres.	
2.	<ul> <li>RPWs that flow directly or indirectly into TNWs.</li> <li>Tributaries of TNWs where tributaries typically flow year-round are jurisdictional. Provide data and rationale indicating that tributary is perennial:</li> <li>Tributaries of TNW where tributaries have continuous flow "seasonally" (e.g., typically three months each year) are jurisdictional. Data supporting this conclusion is provided at Section III.B. Provide rationale indicating that tributary flow seasonally:</li> </ul>	
	Provide estimates for jurisdictional waters in the review area (check all that apply):  Tributary waters: linear feet wide.  Other non-wetland waters: acres.  Identify type(s) of waters:	
3.	Non-RPWs <sup>8</sup> that flow directly or indirectly into TNWs.  Waterbody that is not a TNW or an RPW, but flows directly or indirectly into a TNW, and it has a significant nexus with a TNW is jurisdictional. Data supporting this conclusion is provided at Section III.C.	
	Provide estimates for jurisdictional waters within the review area (check all that apply):	

<sup>8</sup>See Footnote # 3.

	☐ Tributary waters: linear feet, wide. ☐ Other non-wetland waters: acres. Identify type(s) of waters:			
<ul> <li>Wetlands directly abutting an RPW that flow directly or indirectly into TNWs.         Wetlands directly abut RPW and thus are jurisdictional as adjacent wetlands.         Wetlands directly abutting an RPW where tributaries typically flow year-round. Provide data and rationale indirectly indirectly in perennial in Section III.D.2, above. Provide rationale indicating that wetland is directly abutting an abutting abutting an abutting an abutting abutting abutting an abutting abut</li></ul>				
	☐ Wetlands directly abutting an RPW where tributaries typically flow "seasonally." Provide data indicating that tributary is seasonal in Section III.B and rationale in Section III.D.2, above. Provide rationale indicating that wetland is directly abutting an RPW:			
	Provide acreage estimates for jurisdictional wetlands in the review area: acres.			
5.	Wetlands adjacent to but not directly abutting an RPW that flow directly or indirectly into TNWs.  Wetlands that do not directly abut an RPW, but when considered in combination with the tributary to which they are adjacent and with similarly situated adjacent wetlands, have a significant nexus with a TNW are jurisidictional. Data supporting this conclusion is provided at Section III.C.			
	Provide acreage estimates for jurisdictional wetlands in the review area: acres.			
6.	Wetlands adjacent to non-RPWs that flow directly or indirectly into TNWs.  Wetlands adjacent to such waters, and have when considered in combination with the tributary to which they are adjacent and with similarly situated adjacent wetlands, have a significant nexus with a TNW are jurisdictional. Data supporting this conclusion is provided at Section III.C.			
	Provide estimates for jurisdictional wetlands in the review area: acres.			
7.	Impoundments of jurisdictional waters.  As a general rule, the impoundment of a jurisdictional tributary remains jurisdictional.  Demonstrate that impoundment was created from "waters of the U.S.," or  Demonstrate that water meets the criteria for one of the categories presented above (1-6), or  Demonstrate that water is isolated with a nexus to commerce (see E below).			
SUC	PLATED [INTERSTATE OR INTRA-STATE] WATERS, INCLUDING ISOLATED WETLANDS, THE USE, GRADATION OR DESTRUCTION OF WHICH COULD AFFECT INTERSTATE COMMERCE, INCLUDING ANY CH WATERS (CHECK ALL THAT APPLY): 10 which are or could be used by interstate or foreign travelers for recreational or other purposes. from which fish or shellfish are or could be taken and sold in interstate or foreign commerce. which are or could be used for industrial purposes by industries in interstate commerce. Interstate isolated waters. Explain: Other factors. Explain:			
Ide	ntify water body and summarize rationale supporting determination:			
	vide estimates for jurisdictional waters in the review area (check all that apply): Tributary waters: linear feet, wide. Other non-wetland waters: acres. Identify type(s) of waters: Wetlands: acres.			
	N-JURISDICTIONAL WATERS, INCLUDING WETLANDS (CHECK ALL THAT APPLY):  If potential wetlands were assessed within the review area, these areas did not meet the criteria in the 1987 Corps of Engineers Wetland Delineation Manual and/or appropriate Regional Supplements.  Review area included isolated waters with no substantial nexus to interstate (or foreign) commerce.  Prior to the Jan 2001 Supreme Court decision in "SWANCC," the review area would have been regulated based solely on the "Migratory Bird Rule" (MBR).			

E.

F.

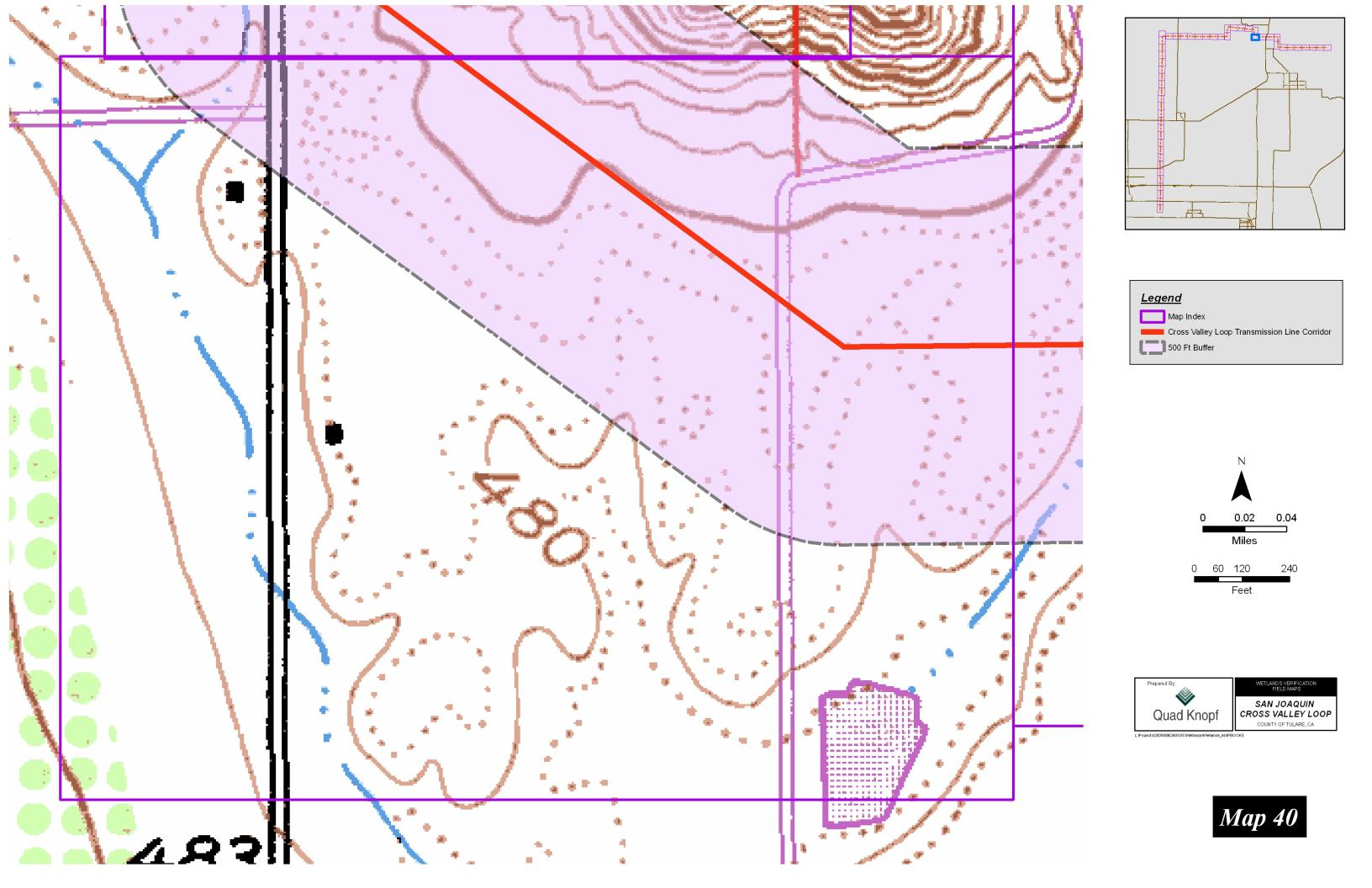
<sup>&</sup>lt;sup>9</sup> To complete the analysis refer to the key in Section III.D.6 of the Instructional Guidebook.

<sup>10</sup> Prior to asserting or declining CWA jurisdiction based solely on this category, Corps Districts will elevate the action to Corps and EPA HQ for review consistent with the process described in the Corps/EPA Memorandum Regarding CWA Act Jurisdiction Following Rapanos.

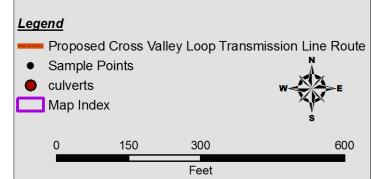
	☐ Waters do not meet the "Significant Nexus" standard, where such a finding is required for jurisdiction. Explain: ☐ Other: (explain, if not covered above):		
Provide acreage estimates for non-jurisdictional waters in the review area, where the <u>sole</u> potential basis of jurisdiction is the MBR factors (i.e., presence of migratory birds, presence of endangered species, use of water for irrigated agriculture), using best profess; judgment (check all that apply):			
	Non-wetland waters (i.e., rivers, streams): linear feet, wide.  □ Lakes/ponds: acres.		
	☐ Other non-wetland waters: acres. List type of aquatic resource: ☐ Wetlands: acres.		
	Provide acreage estimates for non-jurisdictional waters in the review area that do not meet the "Significant Nexus" standard, where such a finding is required for jurisdiction (check all that apply):		
	Non-wetland waters (i.e., rivers, streams): linear feet, wide.  ☐ Lakes/ponds: acres.		
	☐ Other non-wetland waters: acres. List type of aquatic resource: ☐ Wetlands: 0.03 acres.		
<u>SE</u>	CTION IV: DATA SOURCES.		
A.	SUPPORTING DATA. Data reviewed for JD (check all that apply - checked items shall be included in case file and, where checked and requested, appropriately reference sources below):		
	Maps, plans, plots or plat submitted by or on behalf of the applicant/consultant:		
	<ul> <li>✓ Data sheets prepared/submitted by or on behalf of the applicant/consultant.</li> <li>✓ Office concurs with data sheets/delineation report.</li> </ul>		
	Office does not concur with data sheets/delineation report.		
	☐ Data sheets prepared by the Corps: ☐ Corps navigable waters' study:		
	U.S. Geological Survey Hydrologic Atlas:		
	USGS NHD data.		
	USGS 8 and 12 digit HUC maps.		
	<ul> <li>☑ U.S. Geological Survey map(s). Cite scale &amp; quad name: 1:24K; CA-EXETER</li> <li>☑ USDA Natural Resources Conservation Service Soil Survey. Citation:</li> </ul>		
	National wetlands inventory map(s). Cite name:		
	State/Local wetland inventory map(s):		
	FEMA/FIRM maps:  100-year Floodplain Elevation is: (National Geodectic Vertical Datum of 1929)		
	☐ 100-year Floodplain Elevation is: (National Geodectic Vertical Datum of 1929) ☐ Photographs: ☐ Aerial (Name & Date): September 23, 2009		
	or Other (Name & Date):		
	Previous determination(s). File no. and date of response letter:		
	Applicable/supporting case law:		

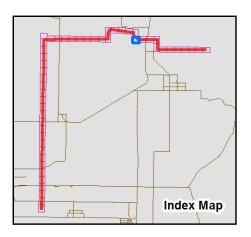
# B. ADDITIONAL COMMENTS TO SUPPORT JD:

The wetland ep19 meets the three wetland criteria, however it is not hydrologically connected to any other waterbodies. It is isolated. ep19 is located in grazing land with an undulating landscape. Topographical rises immediately adjacent to ep19 prevent ep19 from having a surface hydrologic connection with another feature. ep19 collects runoff from the surrounding topography but there is no outlet for the water in ep19 to go elsewhere. ep19 is a half-mile from Cottonwood Creek, a non-RPW that flows into a TNW, but there is an orchard located across that entire half-mile and there are several hills, all of which would obstruct overland flow between the two features.









ir .		
	Jurisdictional	0.000
	Wetlands	0.000
	Ephemeral Pools (ep)	0.000
	Vernal Swale (vs)	0.000
	Wet Ditch (wd)	0.000
	Ponding Basins (pond)	0.000
	Non-wetland Waters of the U.S.	0.000
	Channels OHW (dc)	0.000
	Ditches OHW (d)	0.000
	Riverine OHW (riv)	0.000
	Lined Canals (Ic)	0.000
	Non-Jurisdictional	0.477
	Wetlands	0.477
	Ephemeral Pools (ep)	0.477
	Vernal Swale (vs)	0.000
	Wet Ditch (wd)	0.000
	Ponding Basins (pond)	0.000
	Non-wetland Waters of the U.S.	0.000
	Channels OHW (dc)	0.000
	Ditches OHW (d)	0.000
	Riverine OHW (riv)	0.000
	Lined Canals (lc)	0.000
	Linea Canais (IC)	Acres = (ac)
		Acies - (ac)

