APPROVED JURISDICTIONAL DETERMINATION FORM U.S. Army Corps of Engineers

JD Status: DRAFT

SECTION I: BACKGROUND INFORMA	TION
A. REPORT COMPLETION DATE FOR APPROVED	JURISDICTIONAL DETERMINATION (JD): 22-Jul-2008
B. DISTRICT OFFICE, FILE NAME, AND NUMBER:	Sacramento District, SPK-2008-00023-UO-JD2
C. PROJECT LOCATION AND BACKGROUND INFO	ORMATION:
State:	UT - Utah
County/parish/borough:	Box Elder
City:	Corinne
Lat:	41.6014
Long:	-112.1678
Universal Transverse Mercator:	
Name of nearest waterbody:	Malad River
Name of nearest Traditional Navigable Water (TNW):	
Name of watershed or Hydrologic Unit Code (HUC):	16010204
Check if map/diagram of review area and/or potential Check if other sites (e.g., offsite mitigation sites, disp	al jurisdictional areas is/are available upon request. posal sites, etc¿) are associated with the action and are recorded on a different JD form.
D. REVIEW PERFORMED FOR SITE EVALUATION	:
Office Determination Date:	
✓ 18-Jan-2008 Field Determination Date(s):	
SECTION II: SUMMARY OF FINDINGS	

A. RHA SECTION 10 DETERMINATION OF JURISDICTION

There [] "navigable waters of the U.S." within Rivers and Harbors Act (RHA) jurisdiction (as defined by 33 CFR part 329) in the review area. Waters subject to the ebb and flow of the tide. Waters are presently used, or have been used in the past, or may be susceptible for use to transport interstate or foreign commerce. Explain:

B. CWA SECTION 404 DETERMINATION OF JURISDICTION.

There [] "waters of the U.S." within Clean Water Act (CWA) jurisdiction (as defined by 33 CFR part 328) in the review area.

7/24/2008 1:41 PM 1 of 8

1. Waters of the U.S.

a. Indicate presence of waters of U.S. in review area: 1

Water Name	Water Type(s) Present	
Ditch-1	Isolated (interstate or intrastate) waters, including isolated wetlands	
W-1	Isolated (interstate or intrastate) waters, including isolated wetlands	
W-2	Isolated (interstate or intrastate) waters, including isolated wetlands	
W-5	Isolated (interstate or intrastate) waters, including isolated wetlands	

b. Identify (estimate) size of waters of the U.S. in the review area:

Area: 2.9 (m²) Linear: 139.3 (m)

c. Limits (boundaries) of jurisdiction:

based on: 1987 Delineation Manual.

OHWM Elevation: (if known)

2. Non-regulated waters/wetlands:³

Potentially jurisdictional waters and/or wetlands were assessed within the review area and determined to be not jurisdictional. Explain: Three wetland areas (W-1, W-2 and W-5) and one ditch (Ditch-1) were determined to be isolated with no hydrologic connection to navigable waters (See attached delineation map). Wetland W-1 is 0.19 acre, located in the northern border of the property and lacks any ditch or pipe that would connect it to another downstream water body. W-2 is a 2.55-acre Salicornia dominated wetland that flows directly into D-1, a 457-foot long ditch. D-1 connects and flows into W-5, an emergent marsh, via a culvertunderneath the Corinne Canal. At this location the Corinne Canal is elevated 6-10 feet above D-1 and may leak water into D-1/W-5; D-1 or W-5 do not contribute water to the canal. The wetland and ditch appear to be within a historic stream channel. Although the remnants of the channel are still visible on recent aerial photography, the channel has been highly disturbed from agricultural practices. Some sections of the channel have been completely plowed over and no longer slope downstream. Information obtained through a dye test conducted by the applicant's agent in late March and early April of 2008 indicate that W-2, D-1, and W-5 are within a closed basin with no outlet. There are manhole access points for an underground tile drain system within the survey area. The tile drain system does connect directly with a ditch along the southern boundary, however these manholes are located topographically higher than the wetlands and there was no visual evidence that water from the wetlands enters the drain system from these points. Since there is known possible connection between these features and a downstream tributary, they have been determined to be isolated and non-jurisdictional.

SECTION III: CWA ANALYSIS

A. TNWs AND WETLANDS ADJACENT TO TNWs

1.TNW

Not Applicable.

2. Wetland Adjacent to TNW

Not Applicable.

B. CHARACTERISTICS OF TRIBUTARY (THAT IS NOT A TNW) AND ITS ADJACENT WETLANDS (IF ANY):

1. Characteristics of non-TNWs that flow directly or indirectly into TNW

(i) General Area Conditions:

Watershed size: []

Average annual snowfall: inches Average annual snowfall: inches
(ii) Physical Characteristics (a) Relationship with TNW:
Tributary flows directly into TNW. Tributary flows through [] tributaries before entering TNW.:Number of tributaries
Project waters are [] river miles from TNW. Project waters are [] river miles from RPW. Project Waters are [] aerial (straight) miles from TNW. Project waters are [] aerial(straight) miles from RPW.
Project waters cross or serve as state boundaries. Explain:
Identify flow route to TNW: ⁵
Tributary Stream Order, if known: Not Applicable.
(b) General Tributary Characteristics: Tributary is: Not Applicable.
Tributary properties with respect to top of bank (estimate): Not Applicable.
Primary tributary substrate composition: Not Applicable.
Tributary (conditions, stability, presence, geometry, gradient): Not Applicable.
(c) Flow: Not Applicable.
Surface Flow is: Not Applicable.

Subsurface Flow: Not Applicable.
Tributary has: Not Applicable.
If factors other than the OHWM were used to determine lateral extent of CWA jurisdiction: High Tide Line indicated by: Not Applicable.
Mean High Water Mark indicated by: Not Applicable.
(iii) Chemical Characteristics: Characterize tributary (e.g., water color is clear, discolored, oily film; water quality;general watershed characteristics, etc.). Not Applicable.
(iv) Biological Characteristics. Channel supports: Not Applicable.
2. Characteristics of wetlands adjacent to non-TNW that flow directly or indirectly into TNW
(i) Physical Characteristics: (a) General Wetland Characteristics: Properties: Not Applicable.
(b) General Flow Relationship with Non-TNW: Flow is: Not Applicable.
Surface flow is: Not Applicable.
Subsurface flow: Not Applicable.
(c) Wetland Adjacency Determination with Non-TNW: Not Applicable.

(d)	Proximity	(Relationship)	to TNW:
-----	-----------	----------------	---------

Not Applicable.

(ii) Chemical Characteristics:

Characterize tributary (e.g., water color is clear, discolored, oily film; water quality; general watershed characteristics, etc.). Not Applicable.

(iii) Biological Characteristics. Wetland supports:

Not Applicable.

3. Characteristics of all wetlands adjacent to the tributary (if any):

All wetlands being considered in the cumulative analysis:

Not Applicable.

Summarize overall biological, chemical and physical functions being performed:

Not Applicable.

C. SIGNIFICANT NEXUS DETERMINATION

A significant nexus analysis will assess the flow characteristics and functions of the tributary itself and the functions performed by any wetlands adjacent to the tributary to determine if they significantly affect the chemical, physical, and biological integrity of a TNW. For each of the following situations, a significant nexus exists if the tributary, in combination with all of its adjacent wetlands, has more than a speculative or insubstantial effect on the chemical, physical and/or biological integrity of a TNW. Considerations when evaluating significant nexus include, but are not limited to the volume, duration, and frequency of the flow of water in the tributary and its proximity to a TNW, and the functions performed by the tributary and all its adjacent wetlands. It is not appropriate to determine significant nexus based solely on any specific threshold of distance (e.g. between a tributary and its adjacent wetland or between a tributary and the TNW). Similarly, the fact an adjacent wetland lies within or outside of a floodplain is not solely determinative of significant nexus.

Significant Nexus: Not Applicable

D. DETERMINATIONS OF JURISDICTIONAL FINDINGS. THE SUBJECT WATERS/WETLANDS ARE:

1. TNWs and Adjacent Wetlands:

Not Applicable.

2. RPWs that flow directly or indirectly into TNWs:

Not Applicable.

Provide estimates for jurisdictional waters in the review area:

Not Applicable.

3. Non-RPWs that flow directly or indirectly into TN	Ws: ⁸
Not Applicable.	

Provide estimates for jurisdictional waters in the review area: Not Applicable.

4. Wetlands directly abutting an RPW that flow directly or indirectly into TNWs. Not Applicable.

Provide acreage estimates for jurisdictional wetlands in the review area: Not Applicable.

5. Wetlands adjacent to but not directly abutting an RPW that flow directly or indirectly into TNWs: Not Applicable.

Provide acreage estimates for jurisdictional wetlands in the review area: Not Applicable.

6. Wetlands adjacent to non-RPWs that flow directly or indirectly into TNWs: Not Applicable.

Provide estimates for jurisdictional wetlands in the review area: Not Applicable.

7. Impoundments of jurisdictional waters: 9
Not Applicable.

E. ISOLATED [INTERSTATE OR INTRA-STATE] WATERS INCLUDING ISOLATED WETLANDS, THE USE, DEGRADATION OR DESTRUCTION OF WHICH COULD AFFECT INTERSTATE COMMERCE, INCLUDING ANY SUCH WATERS: 10

Waters Name	Interstate\Foreign Travelers	Fish/Shellfish Commerce	Industrial Commerce	Interstate Isolated	Explain	Other Factors	Explain
Ditch-1	-	-	-	-	-	-	-
W-1	-	-	-	-	-	-	-
W-2	-	-	-	-	-	-	-
W-5	-	-	-	-	-	-	-

Identify water body and summarize rationale supporting determination:

Water Name	Adjacent To TNW Rationale	TNW Rationale	
Ditch-1	-	-	
W-1	-	-	

W-2	-	-
W-5	-	-

Provide estimates for jurisdictional waters in the review area:

Water Name	Туре	Size (Linear) (m)	Size (Area) (m²)
Ditch-1	Isolated (interstate or intrastate) waters, including isolated wetlands	139.2936	-
W-1	Isolated (interstate or intrastate) waters, including isolated wetlands	-	768.90264
W-2	Isolated (interstate or intrastate) waters, including isolated wetlands	-	10319.4828
W-5	Isolated (interstate or intrastate) waters, including isolated wetlands	-	647.49696
Total:		139.2936	11735.8824

F. NON-JURISDICTIONAL WATERS. INCLUDING WETLANDS
If potential wetlands were assessed within the review area, these areas did not meet the criteria in the 1987 Corps of Engineers Wetland Delineation Manual and/or appropriate Regional Supplements:
Review area included isolated waters with no substantial nexus to interstate (or foreign) commerce:
Prior to the Jan 2001 Supreme Court decision in "SWANCC," the review area would have been regulated based soley on the "Migratory Bird Rule" (MBR):
Waters do not meet the "Significant Nexus" standard, where such a finding is required for jurisdiction (Explain):
Other (Funicin)
Other (Explain):

Provide acreage estimates for non-jurisdictional waters in the review area, where the sole potential basis of jurisdiction is the MBR factors (ie., presence of migratory birds, presence of endangered species, use of water for irrigated agriculture), using best professional judgment:

Water Name	Туре	Size (Linear) (m)	Size (Area) (m²)
Ditch-1	Isolated (interstate or intrastate) waters, including isolated wetlands	139.2936	-
W-1	Isolated (interstate or intrastate) waters, including isolated wetlands	-	768.90264
W-2	Isolated (interstate or intrastate) waters, including isolated wetlands	-	10319.4828
W-5	Isolated (interstate or intrastate) waters, including isolated wetlands	-	647.49696
Total:		139.2936	11735.8824

Provide acreage estimates for non-jurisdictional waters in the review area, that do not meet the "Significant Nexus" standard, where such a finding is required for jurisdiction.

Not Applicable.

SECTION IV: DATA SOURCES.

A. SUPPORTING DATA. Data reviewed for JD

(listed items shall be included in case file and, where checked and requested, appropriately reference below):

Data Reviewed	Source Label	Source Description
Maps, plans, plots or plat submitted by or on behalf of the applicant/consultant	-	-
Data sheets prepared/submitted by or on behalf of the applicant/consultant	-	-
Office concurs with data sheets/delineation report	SWCA Delineation June 2008	-
U.S. Geological Survey map(s).	USGS 7.5 Minute Quadrangle Tremonton	-
Photographs	-	-
Aerial	-	-
Other information	Dye Test Report June 2008	Performed by Frontier Corporation.

B. ADDITIONAL COMMENTS TO SUPPORT JD:

Description

Three wetland areas (W-1, W-2 and W-5) and one ditch (Ditch-1) were determined to be isolated with no hydrologic connection to navigable waters (See attached delineation map). Wetland W-1 is 0.19 acre, located in the northern border of the property and lacks any ditch or pipe that would connect it to another downstream water body. W-2 is a 2.55-ace Salicornia dominated wetland that flows directly into D-1, a 457-foot long ditch. D-1 connects and flows into W-5, an emergent marsh, via a culvert underneath the Corinne Canal. At this location the Corinne Canal is elevated 6-10 feet above D-1 and may leak water into D-1*W*-5; D-1 or W-5 do not contribute water to the canal. The wetland and ditch appear to be within a historic stream channel. Although the remnants of the channel are still visible on recent aerial photography, the channel has been highly disturbed from agricultural practices. Some sections of the channel have been completely plowed over and no longer slope downstream. Information obtained through a dye test corducted by the applicant's agent in late March and early April of 2008 indicate that W-2, D-1, and W-5 are within a closed basin withno outlet. There are manhole access points for an underground tile drain system within the survey area. The tile drain system does connect directly with a ditch along the southern boundary, however these manholes are located topographically higher than the wetlands and there was no visual evidence that water from the wetlands enters the drain system from these points. Since there is known possble connection between these features and a downstream tributary, they have been determined to be isolated and non-jurisdictional.

¹-Boxes checked below shall be supported by completing the appropriate sections in Section III below.

²-For purposes of this form, an RPW is defined as a tributary that is not a TNW and that typically flows year-round or has continuous flow at least "seasonally" (e.g., typically 3 months).

³-Supporting documentation is presented in Section III.F.

⁴-Note that the Instructional Guidebook contains additional information regarding swales, ditches, washes, and erosional features generally and in the arid West.

⁵-Flow route can be described by identifying, e.g., tributary a, which flows through thereview area, to flow into tributary b, which then flows into TNW.

⁶-A natural or man-made discontinuity in the OHWM does not necessarily sever jurisdiction (e.g., where the stream temporarily flows underground, or where the OHWM has been removed by development or agricultural practics.) Where there is a break in the OHWM that is unrelated to the waterbody's flow regime (e.g., flow over a rock outcrop or through a αlivert), the agencies will look for indicators of flow above and below the break.

⁷-Ibid.

⁸-See Footnote #3.

⁹ -To complete the analysis refer to the key in Section III.D.6 of the Instructional Guidebook.

¹⁰-Prior to asserting or declining CWA jurisdiction based solely on this category, Corps Districts will elevate the action to Corps and EPA HQ for review consistent with the process described in the Corps/EPA Memorandum Regarding CWA Act Jurisdiction Following Rapanos.

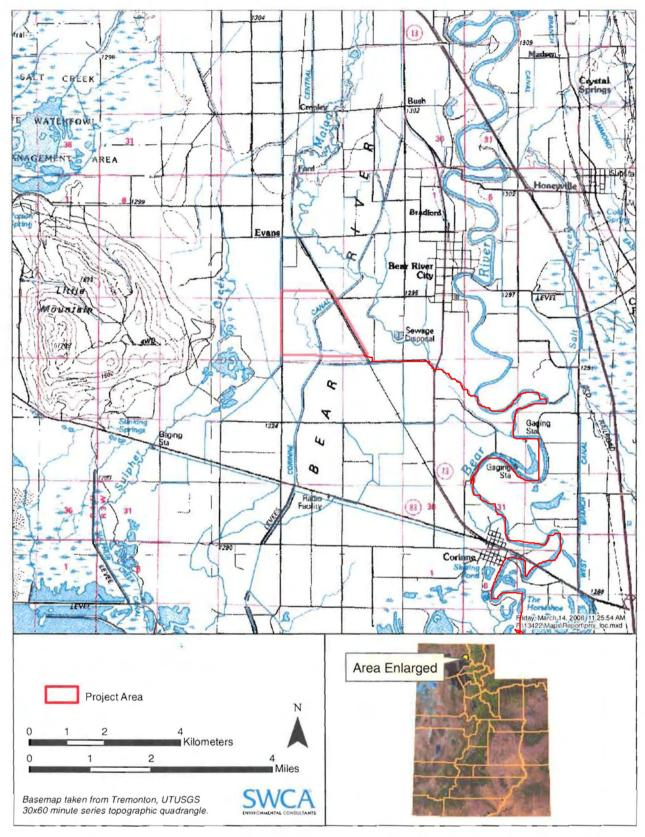


Figure 1. Project Location.

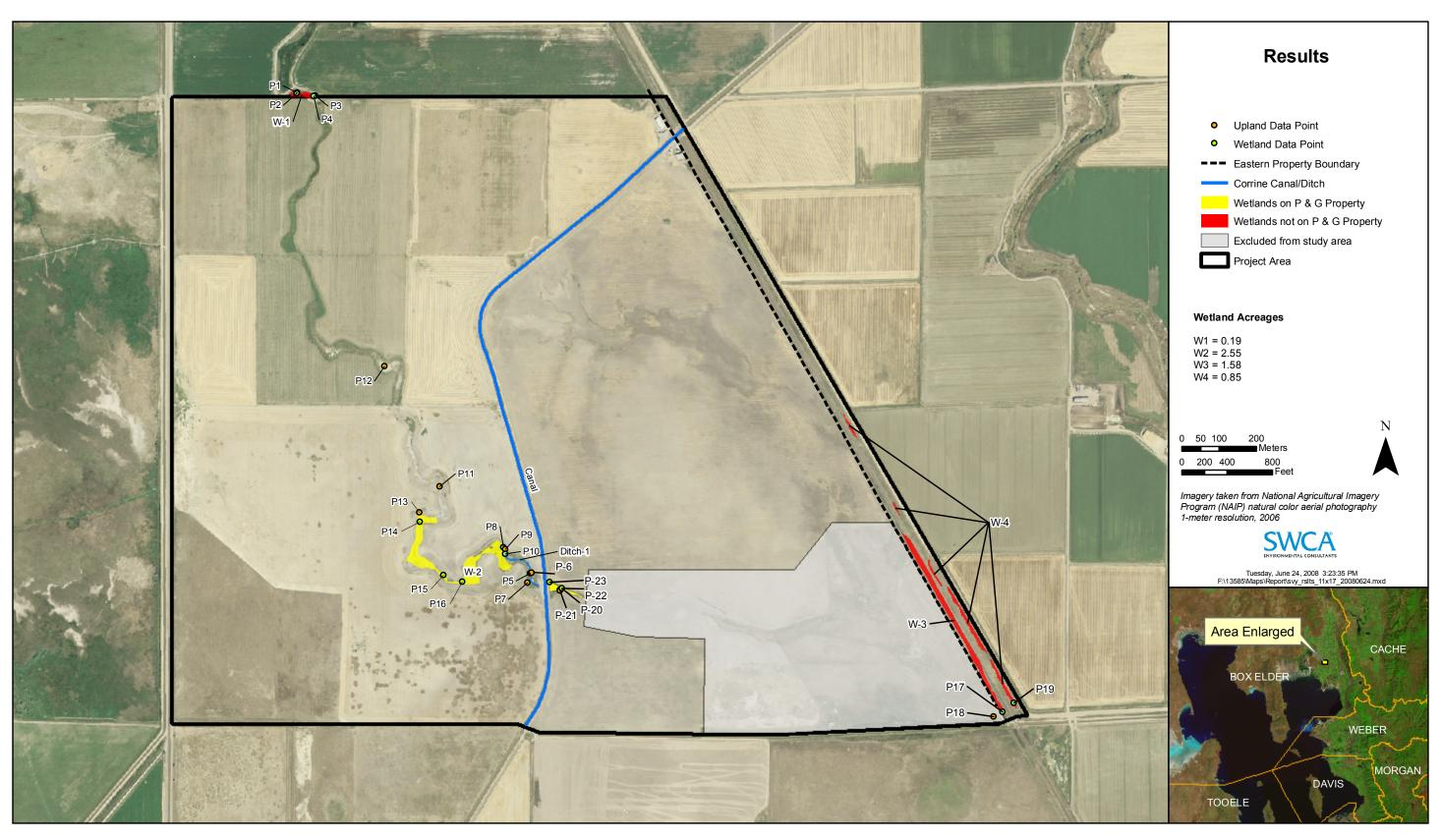


Figure 5. Wetland delineation results.

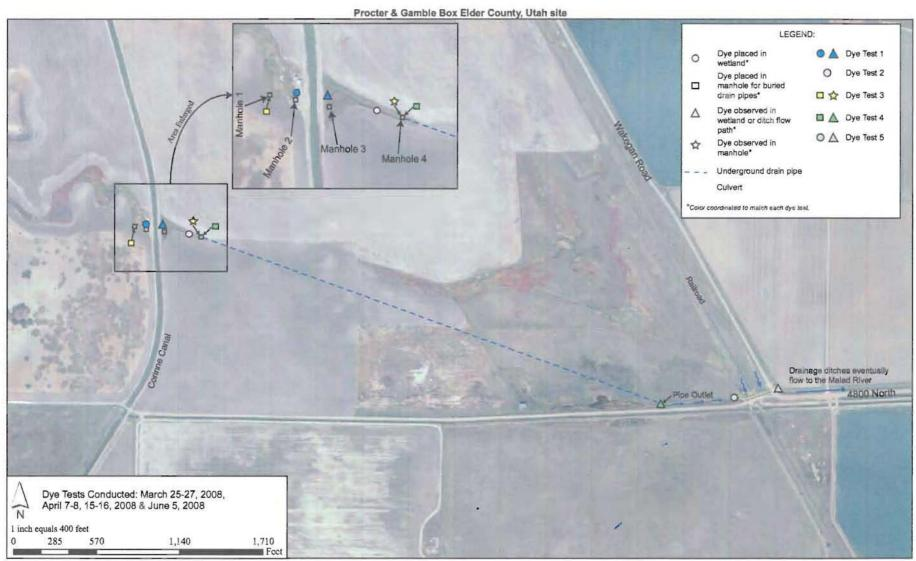


Figure 1. Dye Test Location Map. Individual Dye Test placements are shown.

Procter & Gamble Goldrush Project Wetlands Dye Test Report Frontier Corporation USA June 2008








Photo 11. Looking west at the wetland east of the Corinne Canal, before Dye Test 2 took place. Taken on March 25, 2008.



Photo 12. Looking west at the wetland east of the Corinne Canal, after dye was placed for Dye Test 2. Taken March 25, 2008.



Photo 13. Looking southeast at the wetland east of the Corinne Canal, after dye was placed for Dye Test 2. Taken March 25, 2008.



Photo 14. Looking west at the wetland east of the Corinne Canal, on March 27, 2008 at Dye Test 2. No dye was observed in Manhole 4.

Frontier Corporation USA June 2008